

Major Road: MCKENZIE AVENUE

Minor Road: CEDAR HILL CROSS ROAD

Municipality: District of Saanich

File Name: McKenzie Avenue And Cedar Hill Cross Road - March 2023 - Weekday.xlsx

Location #: TIN000658

Count ID:

Date: March 2, 2023
Day-of-week: Thursday

Intersection Type: 3-leg Signalized: No

Weather: Scattered showers, Partly cloudy, 9°

Vehicle Classification: Car, Trucks, Pedestrian, Bikes

Time of Day	Start	End	Duration
AM	07:30	09:30	02:00
MD	•	ı	-
PM	14:00	18:00	04:00
Total	07:30	18:00	06:00

Notes

Comments

McKenzie Avenue And Cedar Hill Cross Road

- ... - TMC

Thu Mar 2, 2023

Full Length (7:30 AM-9:30 AM, 2 PM-6 PM) All Classes (Motorcycles, Lights, Single-Unit Trucks, Articulated Trucks, Buses, Pedestrians, Bicycles on Road, Bicycles on Crosswalk)

All Movements

ID: 1046081, Location: 48.470932, -123.357335,

Site Code: TIN000658



McElhanney

Provided by: McElhanney Kamloops 710 Laval Crescent, Kamloops, BC, V2C5P3, CA

Leg	Sidew	alk Only	McKenzi	e Av	e			Cedar Hil	l Cross	Rd			McKenzi	e Ave				
Direction	South	oound	Westboui	nd				Northbou	nd				Eastboun	d				
Time	Арр	Ped*	T	L	U	App	Ped*	R	L	U	App	Ped*	R	T	U	Арр	Ped*	Int
2023-03-02 7:30AM	0	1	225	0	0	225	0	1	3	0	4	1	76	179	0	255	0	484
7:45AM	0	1	271	0	0	271	0	4	1	0	5	2	93	269	0	362	0	638
Hourly Total	0	2	496	0	0	496	0	5	4	0	9	3	169	448	0	617	0	1122
8:00AM	0	0	272	0	0	272	0	2	0	0	2	4	86	302	0	388	0	662
8:15AM	0	2	284	0	0	284	0	5	2	0	7	4	94	274	0	368	0	659
8:30AM	0	3	273	0	0	273	0	8	1	0	9	4	109	263	0	372	0	654
8:45AM	0	1	254	0	0	254	0	3	4	0	7	2	102	233	1	336	0	597
Hourly Total	0	6	1083	0	0	1083	0	18	7	0	25	14	391	1072	1	1464	0	2572
9:00AM	0	1	202	0	0	202	0	0	6	0	6	2	101	203	0	304	0	512
9:15AM	0	2	209	0	0	209	0	2	5	0	7	1	73	208	0	281	0	497
9:30AM	0	0	0	0	0	0	0	0	0	0	0	0	0	0	0	0	0	0
Hourly Total	0	3	411	0	0	411	0	2	11	0	13	3	174	411	0	585	0	1009
2:00PM	0	2	224	0	0	224	0	4	19	0	23	5	78	209	0	287	0	534
2:15PM	0	1	271	0	0	271	0	5	8	0	13	0	89	184	0	273	0	557
2:30PM	0	1	273	0	0	273	0	4	7	0	11	3	82	205	0	287	0	571
2:45PM	0	1	345	0	0	345	0	2	6	0	8	22	91	216	0	307	0	660
Hourly Total	0	5	1113	0	0	1113	0	15	40	0	55	30	340	814	0	1154	0	2322
3:00PM	0	3	349	0	0	349	0	4	2	0	6	27	90	201	0	291	0	646
3:15PM	0	3	302	0	0	302	0	3	0	0	3	8	114	251	0	365	0	670
3:30PM	0	1	349	0	0	349	0	4	2	0	6	2	107	208	0	315	0	670
3:45PM	0	3	338	0	0	338	0	0	3	0	3	1	109	218	0	327	0	668
Hourly Total	0	10	1338	0	0	1338	0	11	7	0	18	38	420	878	0	1298	0	2654
4:00PM	0	0	302	0	0	302	0	2	3	0	5	0	104	273	0	377	0	
4:15PM	0		313	0	0	313	0		2	0	5	3	99	252	0	351	0	
4:30PM	0	1	301	0	0	301	0	5	4	0	9	4	113	220	0	333	0	643
4:45PM	0	1	330	0	0	330	0	7	6	0	13	0	98	292	0	390	0	733
Hourly Total	0	5	1246	0	0	1246	0	17	15	0	32	7	414	1037	0	1451	0	2729
5:00PM	0	10	296	0	0	296	0	4	3	0	7	9	101	274	0	375	0	678
5:15PM	0	10	272	0	0	272	1	1	4	0	5	1	97	244	0	341	0	618
5:30PM	0	9	267	0	0	267	1	3	3	0	6	3	94	222	0	316	0	589
5:45PM	0	4	240	0	0	240	0	5	10	0	15	5	79	250	0	329	0	584
Hourly Total	0	33	1075	0	0	1075	2	13	20	0	33	18	371	990	0	1361	0	2469
Total	0	64	6762	0	0	6762	2	81	104	0	185	113	2279	5650	1	7930	0	14877
% Approach	-				0%	-		43.8%	56.2%	0%		-	28.7%	71.2%	0%	_	-	
% Total	0%	_	45.5%			45.5%	_	0.5%	0.7%		1.2%	-	15.3%	38.0%	0%	53.3%	-	_
Motorcycles			10	0	0	10		0	1		1	-	4	7	0	11	-	22
% Motorcycles	_		0.1%			0.1%	-	0%	1.0%		0.5%	-	0.2%	0.1%	0%	0.1%	-	0.1%
Lights	_	_	6440	0	0	6440	-	78	99	0	177	-	2222	5366	1	7589	-	14206
% Lights	_		95.2%				-		95.2%			-	97.5%		100%	95.7%	-	95.5%
Single-Unit Trucks	_		119	0	0	119		2	2	0	4	-	22	80	0	102	-	225
% Single-Unit Trucks	_		1.8%			1.8%	_	2.5%	1.9%		2.2%	-	1.0%	1.4%	0%	1.3%	-	1.5%
Articulated Trucks	_		34	0	0	34	-	0	0		0	-	1	24	0	25	-	59
% Articulated Trucks			0.5%			0.5%	_	0%		0%	0%	-	0%	0.4%	0%	0.3%	-	0.4%
Buses	_		109	0	0	109	-	0	0		0,0	-	23	88	0	111	-	220
% Buses	-		1.6%			1.6%	-	0%		0%	0%	-	1.0%	1.6%	0%	1.4%	-	1.5%
Bicycles on Road	_		50	0	0	50	_	1	2		3	-	7	85	0	92	-	145
% Bicycles on Road		_	0.7%			0.7%	-	1.2%	1.9%		1.6%	-	0.3%	1.5%	0%	1.2%	-	1.0%
Pedestrians	_	42	-	-	-		2		-	-	-	111	-	-	-	-	0	
% Pedestrians	_		-	_	_		100%		_			98.2%	_	-	-		-	_
/0 1 CGC3tHall3		33.070					100/0					50.270	_					

Le	g	Sidewalk	Only	McKenz	ie Av	e			Cedar Hill Cı	Rd			McKenzie A						
Di	rection	Southbou	ınd	Westbou	nd				Northbound					Eastbound					
Tir	ne	App	Ped*	T	L	U	App	Ped*	R	L	U	Арр	Ped*	R	T	U	Арр	Ped*	Int
	Bicycles on Crosswalk	-	22	-	-	-	-	0	-	-	-	-	2	-	-	-	-	0	
	% Bicycles on Crosswalk	-	34.4%	-	-	-	-	0%	-	-	-	-	1.8%	-	-	-	-	-	-

^{*}Pedestrians and Bicycles on Crosswalk. L: Left, R: Right, T: Thru, U: U-Turn

McKenzie Avenue And Cedar Hill Cross Road -

... - TMC

Thu Mar 2, 2023 Full Length (7:30 AM-9:30 AM, 2 PM-6 PM) All Classes (Motorcycles, Lights, Single-Unit Trucks, Articulated Trucks, Buses, Pedestrians, Bicycles on Road, Bicycles on Crosswalk)

All Movements

ID: 1046081, Location: 48.470932, -123.357335,

Site Code: TIN000658

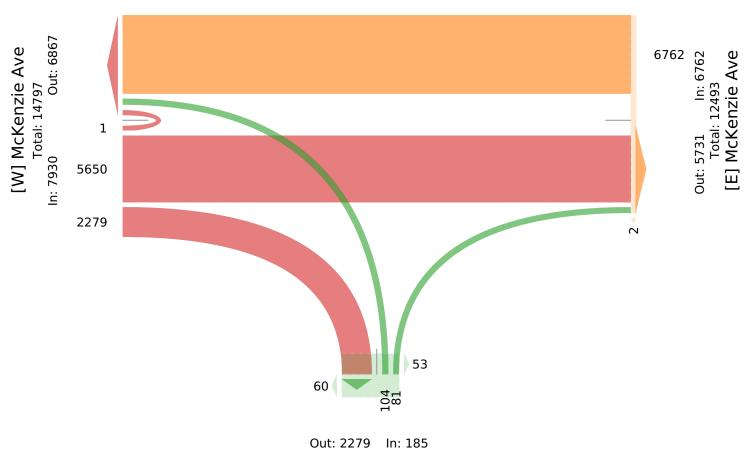


McElhanney

Provided by: McElhanney Kamloops 710 Laval Crescent, Kamloops, BC, V2C5P3, CA

[N] Sidewalk Only





Total: 2464
[S] Cedar Hill Cross Rd

McKenzie Avenue And Cedar Hill Cross Road

- ... - TMC

Thu Mar 2, 2023 AM Peak (7:45 AM - 8:45 AM) All Classes (Motorcycles, Lights, Single-Unit Trucks, Articulated Trucks, Buses, Pedestrians, Bicycles on Road, Bicycles on Crosswalk) All Movements

ID: 1046081, Location: 48.470932, -123.357335,

Site Code: TIN000658



McElhanney

Provided by: McElhanney Kamloops 710 Laval Crescent, Kamloops, BC, V2C5P3, CA

Leg	Sidewalk	Only	McKenz	ie Av	ve			Cedar Hi	ll Cross	Rd			McKenzi					
Direction	Southbour	nd	Westbou	ınd				Northbou	ınd				Eastboun	d				
Time	App	Ped*	T	L	U	App	Ped*	R	L	U	App	Ped*	R	T	U	App	Ped*	Int
2023-03-02 7:45AM	0	1	271	0	0	271	0	4	1	0	5	2	93	269	0	362	0	638
8:00AM	0	0	272	0	0	272	0	2	0	0	2	4	86	302	0	388	0	662
8:15AM	0	2	284	0	0	284	0	5	2	0	7	4	94	274	0	368	0	659
8:30AM	0	3	273	0	0	273	0	8	1	0	9	4	109	263	0	372	0	654
Total	0	6	1100	0	0	1100	0	19	4	0	23	14	382	1108	0	1490	0	2613
% Approach	-	-	100%	0%	0%	-	-	82.6%	17.4%	0%	-	-	25.6%	74.4%	0%	-	-	
% Total	0%	-	42.1%	0%	0%	42.1%	-	0.7%	0.2%	0%	0.9%	-	14.6%	42.4%	0%	57.0%	-	
PHF	-	-	0.963	-	-	0.963	-	0.563	0.500	-	0.611	-	0.874	0.920	-	0.963	-	0.986
Motorcycles	0	-	2	0	0	2	-	0	0	0	0	-	0	3	0	3	-	5
% Motorcycles	-	-	0.2%	0%	0%	0.2%	-	0%	0%	0%	0%	-	0%	0.3%	0%	0.2%	-	0.2%
Lights	0	-	1031	0	0	1031	-	17	4	0	21	-	367	1023	0	1390	-	2442
% Lights	-	-	93.7%	0%	0%	93.7%	-	89.5%	100%	0%	91.3%	-	96.1%	92.3%	0%	93.3%	-	93.5%
Single-Unit Trucks	0	-	17	0	0	17	-	1	0	0	1	-	11	27	0	38	-	56
% Single-Unit Trucks	-	-	1.5%	0%	0%	1.5%	-	5.3%	0%	0%	4.3%	-	2.9%	2.4%	0%	2.6%	-	2.1%
Articulated Trucks	0	-	9	0	0	9	-	0	0	0	0	-	0	8	0	8	-	17
% Articulated Trucks	-	-	0.8%	0%	0%	0.8%	-	0%	0%	0%	0%	-	0%	0.7%	0%	0.5%	-	0.7%
Buses	0	-	27	0	0	27	-	0	0	0	0	-	3	21	0	24	-	51
% Buses	-	-	2.5%	0%	0%	2.5%	-	0%	0%	0%	0%	-	0.8%	1.9%	0%	1.6%	-	2.0%
Bicycles on Road	0	-	14	0	0	14	-	1	0	0	1	-	1	26	0	27	-	42
% Bicycles on Road	-	-	1.3%	0%	0%	1.3%	-	5.3%	0%	0%	4.3%	-	0.3%	2.3%	0%	1.8%	-	1.6%
Pedestrians	-	6	-	-	-	-	0	-	-	-	-	13	-	-	-	-	0	
% Pedestrians	-	100%	-	-	-	-	-	-	-	-	-	92.9%	-	-	-	-	-	
Bicycles on Crosswalk	-	0	-	-	-	-	0	-	-	-	-	1	-	-	-	-	0	
% Bicycles on Crosswalk	-	0%	-	-	-	-	-	-	-	-	-	7.1%	-	-	-	-	-	

^{*}Pedestrians and Bicycles on Crosswalk. L: Left, R: Right, T: Thru, U: U-Turn

McKenzie Avenue And Cedar Hill Cross Road -

... - TMC

Thu Mar 2, 2023 AM Peak (7:45 AM - 8:45 AM) All Classes (Motorcycles, Lights, Single-Unit Trucks, Articulated Trucks, Buses, Pedestrians, Bicycles on Road, Bicycles on Crosswalk) All Movements

ID: 1046081, Location: 48.470932, -123.357335,

Site Code: TIN000658

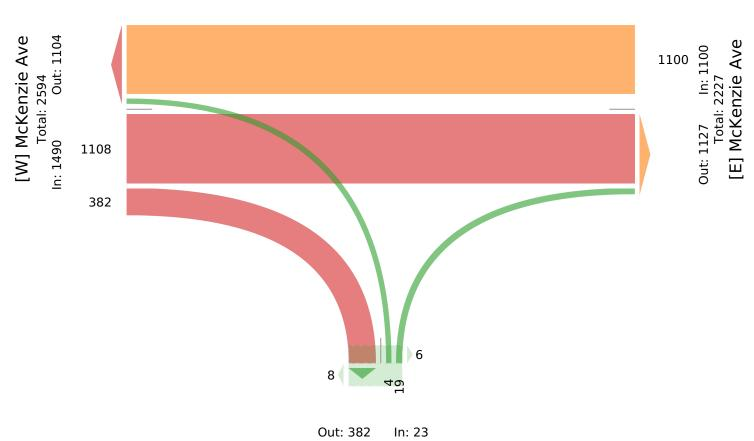


McElhanney

Provided by: McElhanney Kamloops 710 Laval Crescent, Kamloops, BC, V2C5P3, CA

[N] Sidewalk Only





McKenzie Avenue And Cedar Hill Cross Road

- ... - TMC

Thu Mar 2, 2023 PM Peak (4 PM - 5 PM) - Overall Peak Hour All Classes (Motorcycles, Lights, Single-Unit Trucks, Articulated Trucks, Buses, Pedestrians, Bicycles on Road, Bicycles on Crosswalk) All Movements

ID: 1046081, Location: 48.470932, -123.357335,

Site Code: TIN000658



McElhanney

Provided by: McElhanney Kamloops 710 Laval Crescent, Kamloops, BC, V2C5P3, CA

Leg	Sidewalk	Only	McKenz	e Av	/e			Cedar Hi	ll Cross l	Rd			McKenzi					
Direction	Southbour	nd	Westbou	nd				Northbou	nd				Eastbound	d				
Time	Арр	Ped*	Т	L	U	Арр	Ped*	R	L	U	App	Ped*	R	T	U	App	Ped*	Int
2023-03-02 4:00PM	0	0	302	0	0	302	0	2	3	0	5	0	104	273	0	377	0	684
4:15PM	0	3	313	0	0	313	0	3	2	0	5	3	99	252	0	351	0	669
4:30PM	0	1	301	0	0	301	0	5	4	0	9	4	113	220	0	333	0	643
4:45PM	0	1	330	0	0	330	0	7	6	0	13	0	98	292	0	390	0	733
Total	0	5	1246	0	0	1246	0	17	15	0	32	7	414	1037	0	1451	0	272
% Approach	-	-	100%	0%	0%	-	-	53.1%	46.9%	0%	-	-	28.5%	71.5%	0%	-	-	
% Total	0%	-	45.7%	0%	0%	45.7%	-	0.6%	0.5%	0%	1.2%	-	15.2%	38.0%	0%	53.2%	-	
PHF	-	-	0.944	-	-	0.944	-	0.607	0.625	-	0.615	-	0.916	0.887	-	0.930	-	0.93
Motorcycles	0	-	3	0	0	3	-	0	0	0	0	-	2	1	0	3	-	
% Motorcycles	-	-	0.2%	0%	0%	0.2%	-	0%	0%	0%	0%	-	0.5%	0.1%	0%	0.2%	-	0.29
Lights	0	-	1198	0	0	1198	-	17	15	0	32	-	410	1007	0	1417	-	264
% Lights	-	-	96.1%	0%	0%	96.1%	-	100%	100%	0%	100%	-	99.0%	97.1%	0%	97.7%	-	97.0%
Single-Unit Trucks	0	-	12	0	0	12	-	0	0	0	0	-	0	4	0	4	-	10
% Single-Unit Trucks	-	-	1.0%	0%	0%	1.0%	-	0%	0%	0%	0%	-	0%	0.4%	0%	0.3%	-	0.6%
Articulated Trucks	0	-	4	0	0	4	-	0	0	0	0	-	0	0	0	0	-	4
% Articulated Trucks	-	-	0.3%	0%	0%	0.3%	-	0%	0%	0%	0%	-	0%	0%	0%	0%	-	0.1%
Buses	0	-	18	0	0	18	-	0	0	0	0	-	2	10	0	12	-	30
% Buses	-	-	1.4%	0%	0%	1.4%	-	0%	0%	0%	0%	-	0.5%	1.0%	0%	0.8%	-	1.1%
Bicycles on Road	0	-	11	0	0	11	-	0	0	0	0	-	0	15	0	15	-	20
% Bicycles on Road	-	-	0.9%	0%	0%	0.9%	-	0%	0%	0%	0%	-	0%	1.4%	0%	1.0%	-	1.0%
Pedestrians	-	5	-	-	-	-	0	-	-	-	-	7	-	-	-	-	0	
% Pedestrians	-	100%	-	-	-	-	-	-	-	-	-	100%	-	-	-	-	-	
Bicycles on Crosswalk	-	0	-	-	-	-	0	-	-	-	-	0	-	-	-	-	0	
% Bicycles on Crosswalk	-	0%	-	-	-	-	-	-	-	-	-	0%	-	-	-	-	-	

^{*}Pedestrians and Bicycles on Crosswalk. L: Left, R: Right, T: Thru, U: U-Turn

McKenzie Avenue And Cedar Hill Cross Road -

... - TMC

Thu Mar 2, 2023

PM Peak (4 PM - 5 PM) - Overall Peak Hour All Classes (Motorcycles, Lights, Single-Unit Trucks, Articulated Trucks, Buses, Pedestrians, Bicycles on Road, Bicycles on Crosswalk) All Movements

ID: 1046081, Location: 48.470932, -123.357335,

Site Code: TIN000658

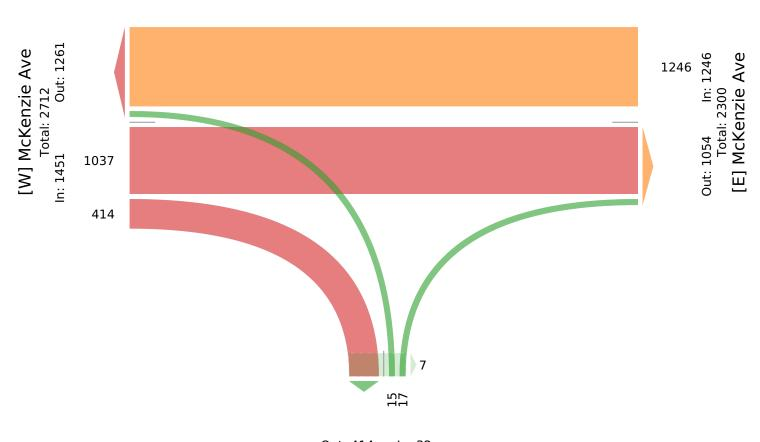


McElhanney

Provided by: McElhanney Kamloops 710 Laval Crescent, Kamloops, BC, V2C5P3, CA

[N] Sidewalk Only





Out: 414 In: 32 Total: 446 [S] Cedar Hill Cross Rd